

# **Access the ECCI Climate Action Map**



Link to the video: <a href="https://www.youtube.com/watch?v=QsPEv2YLRnI&t=555s">https://www.youtube.com/watch?v=QsPEv2YLRnI&t=555s</a>

Link to interactive map: <a href="https://experience.arcgis.com/experience/c2714dd1647449bca511d7f445b73f29/?draft=true">https://experience.arcgis.com/experience/c2714dd1647449bca511d7f445b73f29/?draft=true</a>

#### **Climate Action Map**

from the Net Zero Edinburgh Leadership

Board













Produced by:

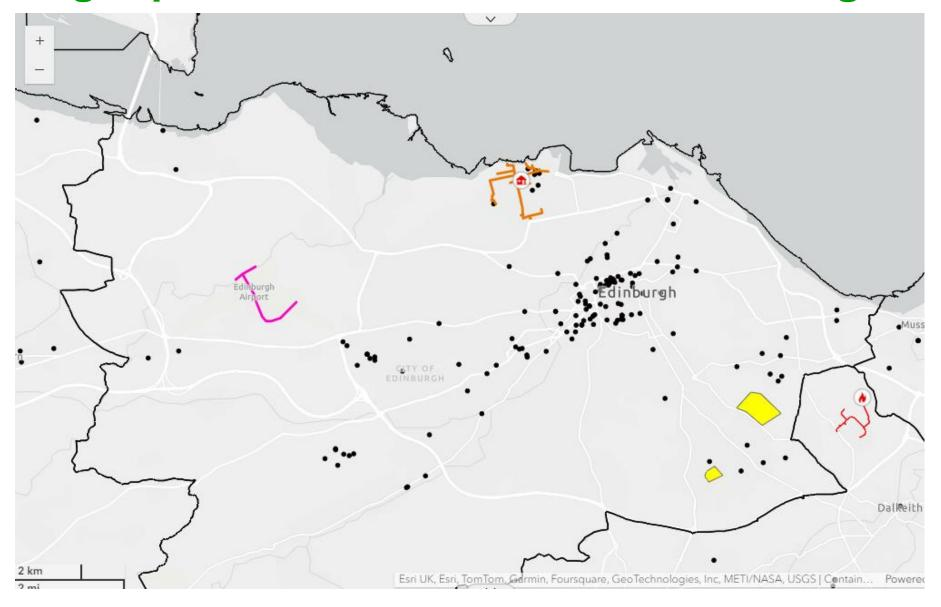


With support from:

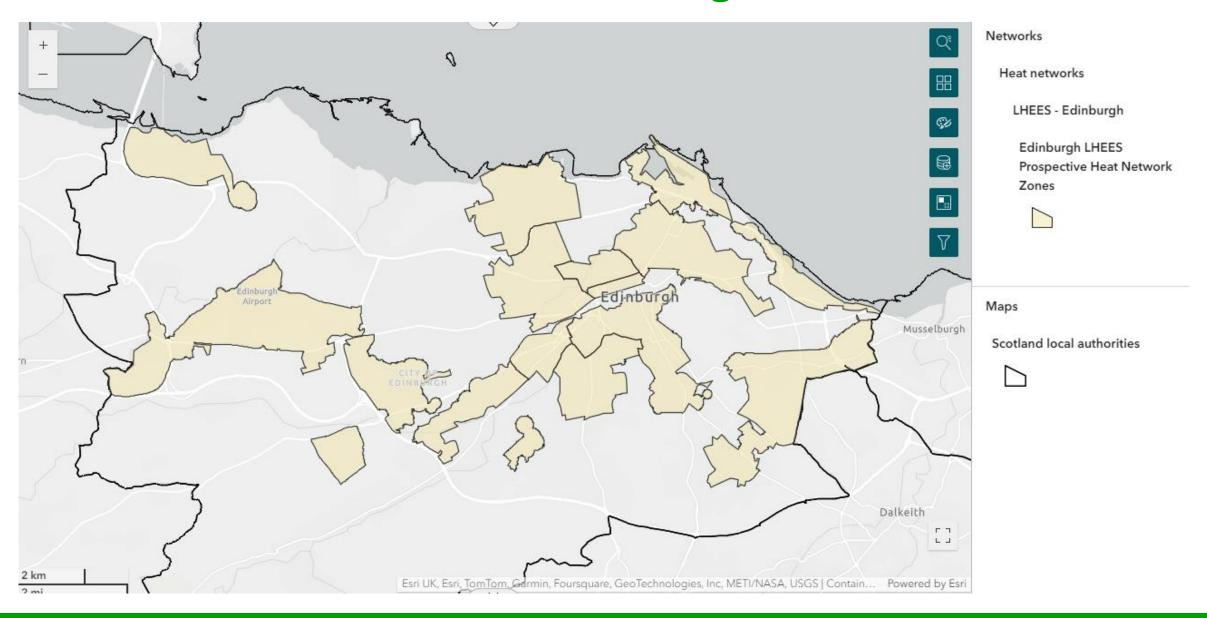




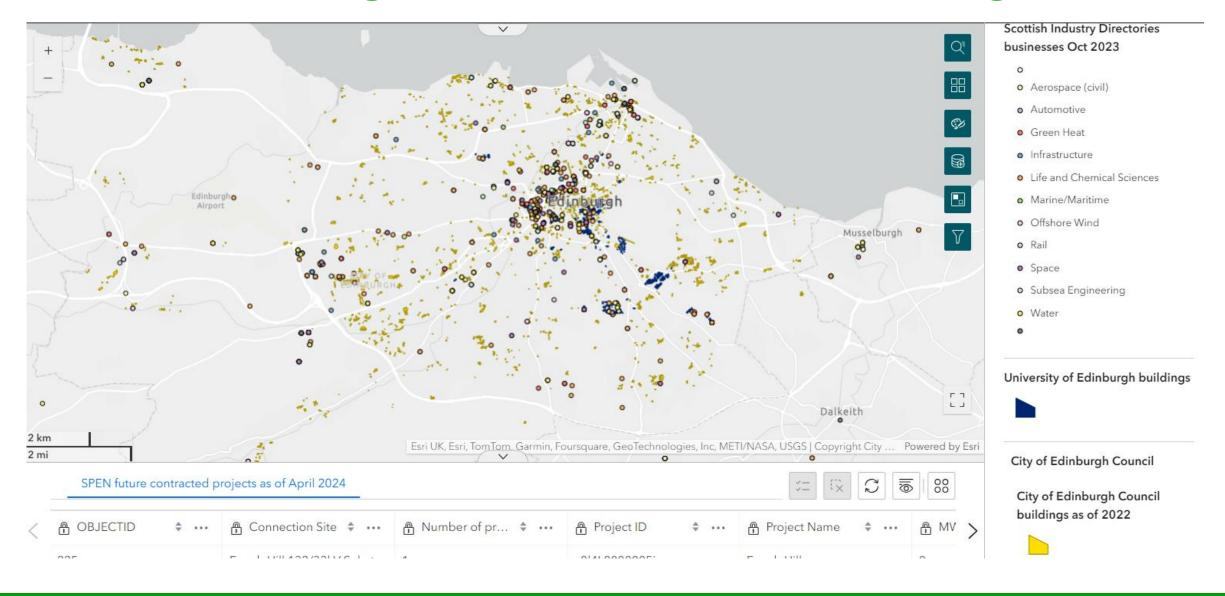
### **Existing & planned heat networks in Edinburgh**



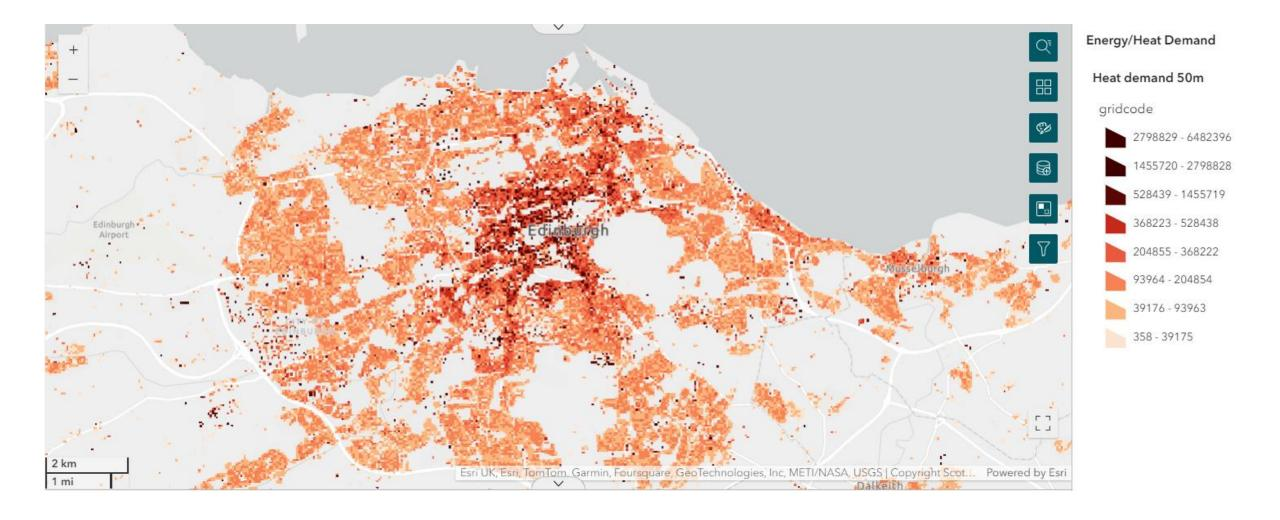
## 17 indicative HN Zones in Edinburgh



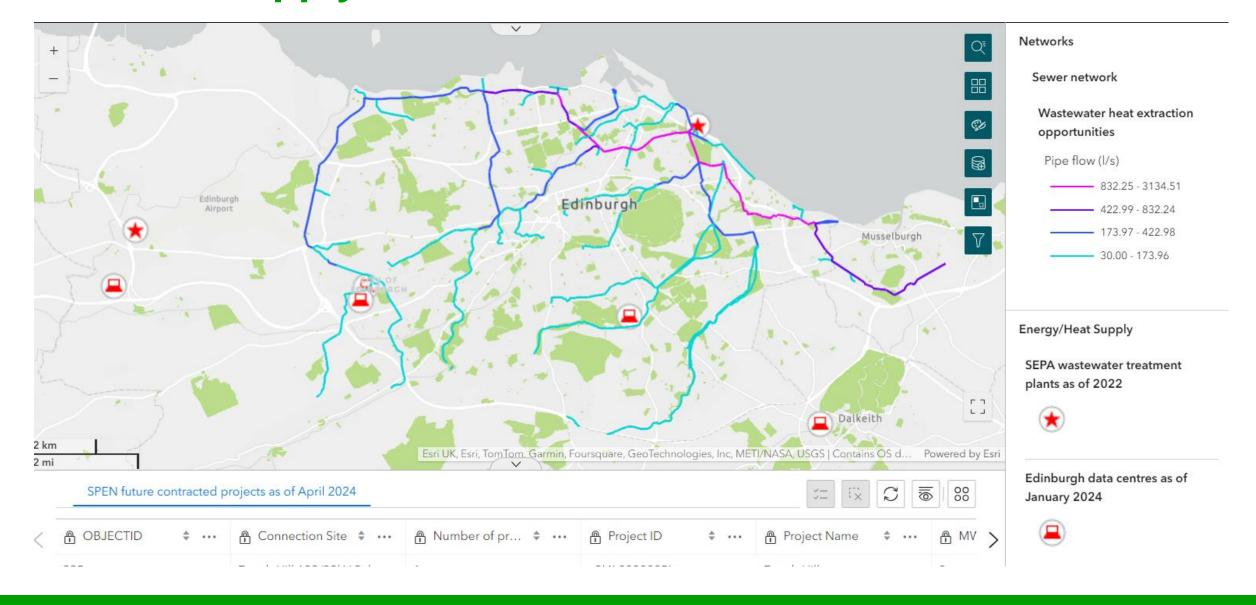
### Potential building anchor loads across Edinburgh



#### Heat demand from buildings across Edinburgh



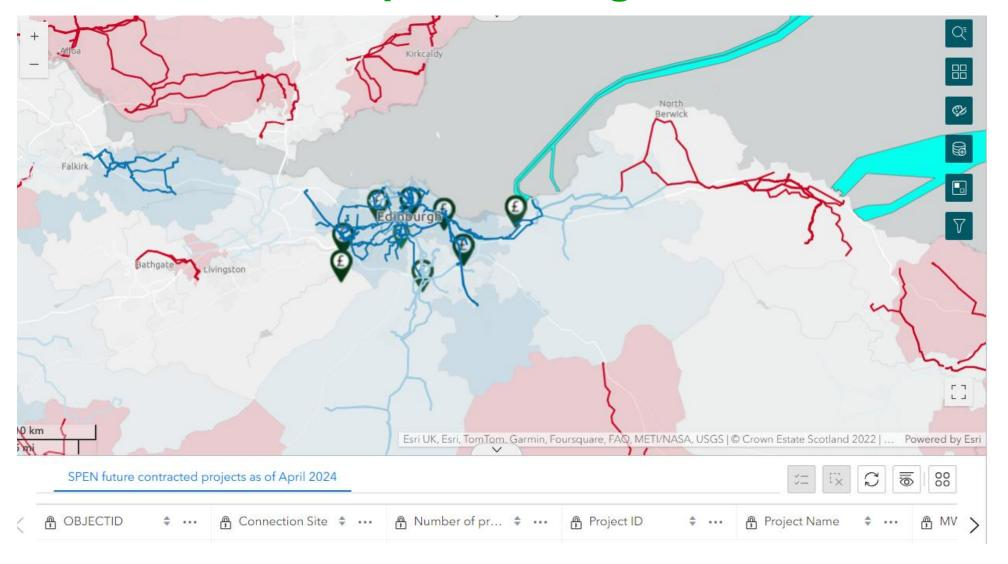
#### Potential supply sites for low carbon heat



### **Access to power**



#### Constraints, new power and grid investment



#### SPEN future contracted projects as of April 2024

- Reactive
- Compensation
- Solar
- Solar and Wind
- Storage Only
- Wind

#### SPEN Edinburgh investments 2024 to 2028

- - £100k £1mil
- £1mil £5mil
- >£5mil
- others

#### Offshore Wind (Crown Estate Scotland)

